

I-375 Reconnecting Communities Project

LOCAL ADVISORY COMMITTEE MEETING

MARCH 12, 2025



Today's Topics

- 1. Evening on Black Bottom and Paradise Valley Recap
- 2. 2025 Local Advisory Committee and Community Meeting Schedule
- 3. Traffic Operations During Construction
- 4. Neighborhood Framework Update
- 5. Design Updates
- 6. Q&A



An Evening on Black Bottom and Paradise Valley

The project team, in partnership with the Charles H. Wright Museum, hosted an Evening on Black Bottom and Paradise Valley on Tuesday, February 25.

The event was an opportunity to learn and talk about the history of the project area, share community stories, and gather input that will help inform how the project acknowledges Black Bottom and Paradise Valley



AN EVENING ON BLACK BOTTOM AND PARADISE VALLEY

1-375 RECONNECTING COMMUNITIES PROJECT



WHAT'S AHEAD FOR 2025





Upcoming Meeting Schedule

Exact dates are tentative

Date	Meeting/Event	Topics	
April 2, 2025	Community Meeting -Neighborhood Framework	Challenges + Opportunities: Early Land Use Scenarios	
May 7, 2025	Local Advisory Committee Meeting- Design and Construction	Draft Traffic Operations During Construction scenarios, Design Updates (Boulevard and Interchange)	
May 14, 2025	Community Meeting – Design and Construction	Draft Traffic Operations During Construction scenarios, Design Updates (Boulevard and Interchange)	
May 19, 2025	Government Advisory Committee Meeting	Project Update, Stakeholder Feedback, Framework, Design Update, Traffic Operations	
June 3, 2025	Community Meeting - Neighborhood Framework	Emerging Ideas for Land Use, Draft Neighborhood Framework Plan	
July 16, 2025	Local Advisory Committee Meeting- Design and Construction	Updated Traffic Operations During Construction Scenarios Design refinements for Boulevard and Interchange	
August 6, 2025	Community Meeting - Design and Construction	Updated Traffic Operations During Construction Scenarios Design refinements	
August 21, 2025	Community Meeting- Final Framework	Present the final 375 Framework	
September 15, 2025	Government Advisory Committee Meeting	Project Update, Stakeholder Feedback, Framework, Design Update, Traffic Operations	
September 23, 2025	Final Framework Document Release	Final Framework Document will be posted on the city's website.	



Traffic Operations During Construction

What We Heard



Traffic Operations During Construction

What We Heard





Maintaining access to businesses and neighborhoods is vital throughout the project.



Ensure clear, consistent, and timely communication regarding road closures and detours



Minimize pedestrian detours and ensure adequate lighting and protection from vehicle traffic.



Effective wayfinding signage to help pedestrians navigate during construction



Consideration of truck loading and unloading patterns when planning detours carefully.



Project impacts on major event traffic, which is already challenging and requires careful planning



Early Works Construction

- Construction south of E Jefferson to build the stormwater outfall will begin this Fall.
- The project will construct a new stormwater trunkline that is the full length of the new boulevard.
- Crossovers at Jefferson Ave. will improve circulation in the central business district.



Early Works Construction

Jefferson Avenue Existing





Early Works Construction

Jefferson Avenue Proposed





I-375 Reconnecting Communities Project

Neighborhood Framework

The City of Detroit Planning & Development Department

LAC Update- March 12, 2025



Framework Overview

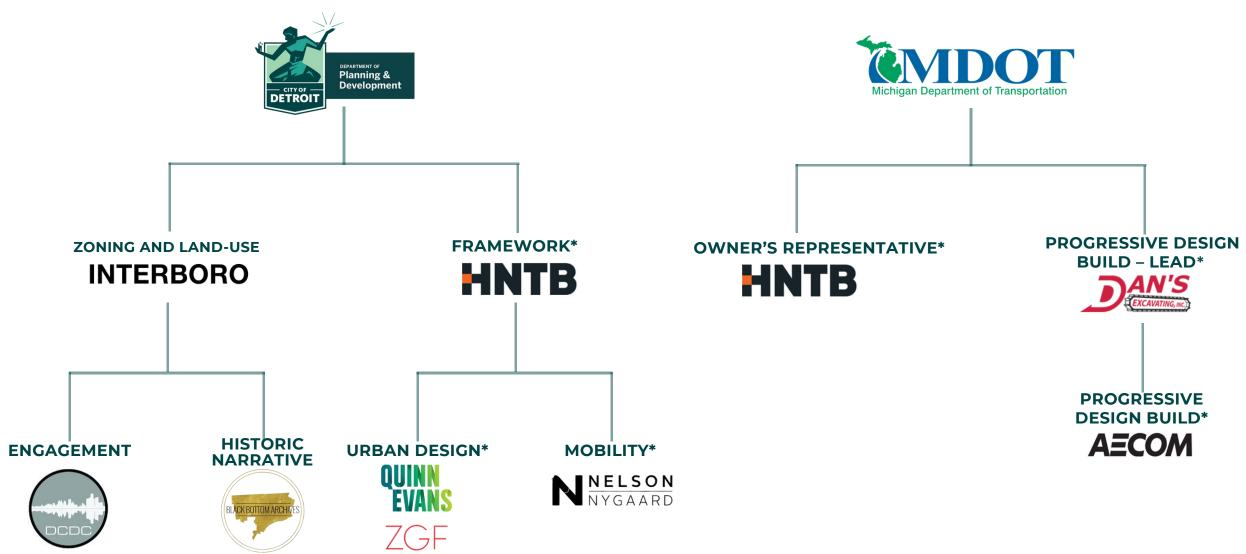
The Neighborhood Framework complements the I-375 Boulevard Design, defines a vision for the new land created by its construction, and connects back to the surrounding communities.

Overall Framework boundaries are in White. Zoning and Land-Use focus is in Yellow.



I-375 NEIGHBORHOOD FRAMEWORK

I-375 BOULEVARD DESIGN & CONSTRUCTION

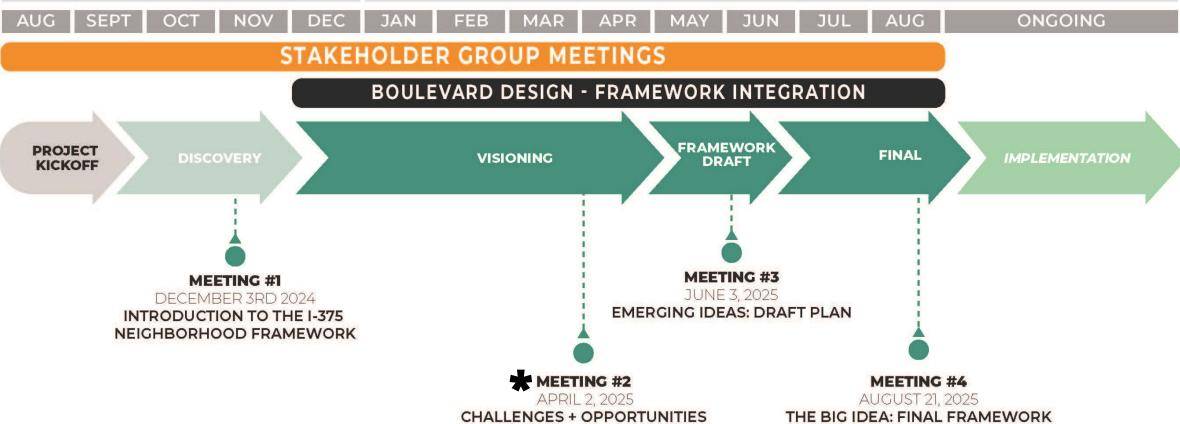


Framework Timeframe September 2024 — August 2025

START END

2024

2025



EARLY LAND-USE SCENARIOS






STAKEHOLDER GROUP	DATE/ Time	LOCATION	ATTENDANCE
Community-Wide (In-Person)	December 3 5:30-7:30pm	The Eastern 3434 Russell St Detroit MI 48207	137
Community-Wide (Online)	December 3 rd Livestream	YouTube	249
Community-Wide (Online - Post December 3-17)	December 17	YouTube	170

Notifications: MDOT Postcard Mailing (13000+ addresses within ½ mile of project area, MDOT media Releases and advisories 14 days ahead if meeting, MDOT and City website, MDOT e-mail, City of Detroit GovDelivery, and various community organizations.

Goal – recording and assessing initial challenges, opportunities, and interests related to zoning and land-use and the broader framework in the project area.







KEY FINDINGS AND THEMES

EQUITABLE DEVELOPMENT –Input included ideas of Community Land Trusts, affordability for low-income (Detroit specific AMI), ability to build wealth, interest of attracting families, environmental sustainability, and preventing gentrification.


MIXED-USE DEVELOPMENT – strong emphasis on density, food access (grocery store/market), and prioritizing pedestrians. Considerations for live – work, supporting entrepreneurs, 24/7 and all season activations.

KEY FINDINGS AND THEMES

LEGACY PRESERVATION – Be inclusive of multiple forms of sharing history and culture: visual, audible, architectural, types of gathering spaces, historic markers, and signage.

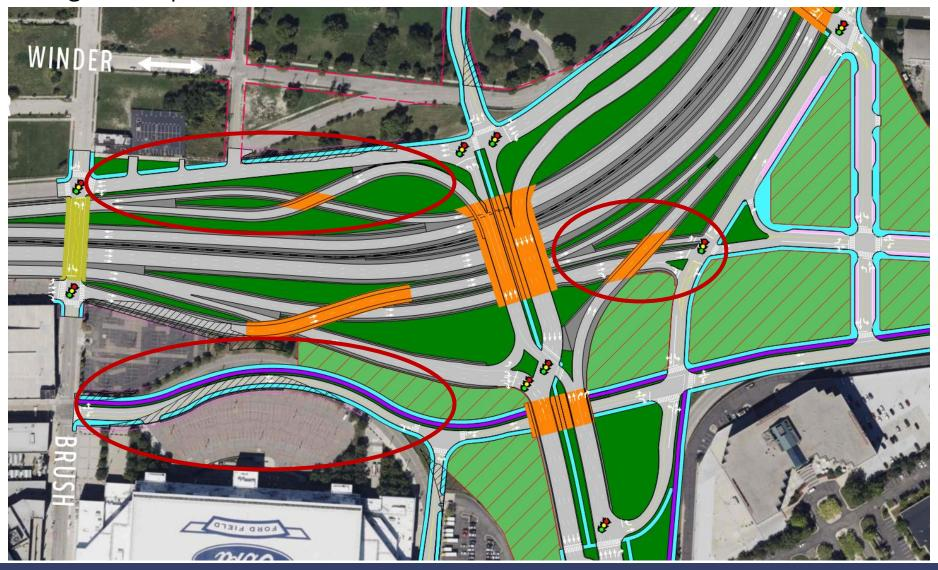
BLEND TRANSITIONS – this theme appeared across scales: between existing neighborhoods and urban fabrics and at smaller scales of roadways and adjacent spaces. Buffering and preserving qualities of residential spaces was also a concern that Lafayette Park residents expressed.

Design Updates



Design Concept Update

Previous Interchange Concept





Design Concept Update

Updated Interchange Concept





Design Concept Discussion

We want your input on key design elements:

- Boulevard features
 - Median treatment
 - Sidewalk widths
- East road features:
 - Travel lanes
 - Street parking

Fixed design concept elements:

- The boulevard alignment
- The number of through vehicle lanes on the new boulevard
- Bike path and sidewalk on east side of the new boulevard

















